

Chapter 6 References

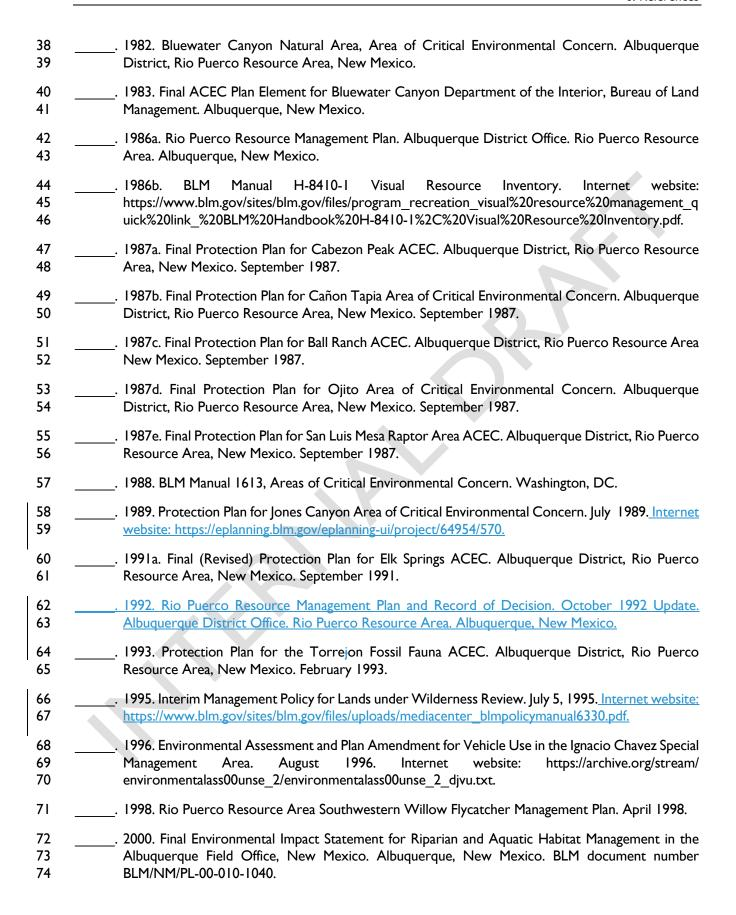


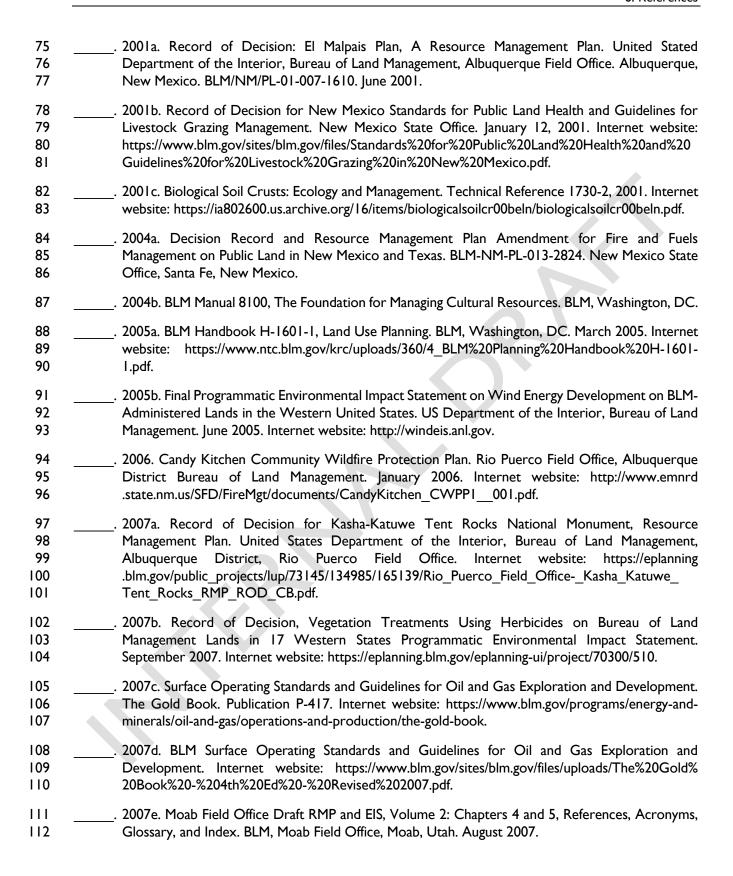
Chapter 6. References

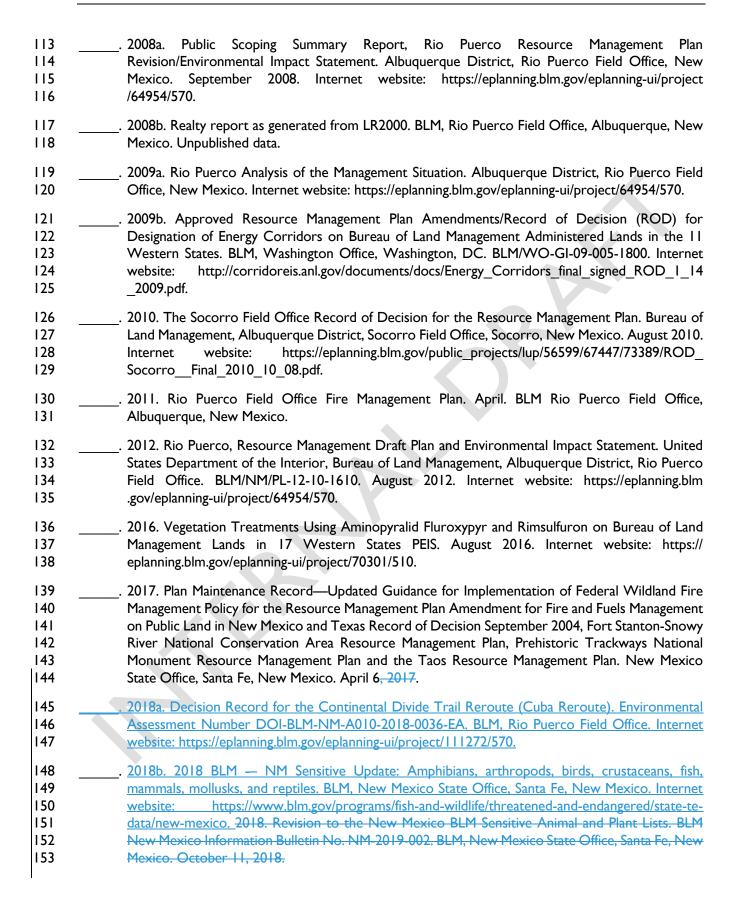
Agee, K. J. 1993. The Influence of Forest Structure on Fire Behavior. College of Forest Resources, University of Washington, Seattle, Washington. Internet website: https://www.fs.fed.us/rm/pubs/rmrs_gtr292/1996_agee.pdf.

I

- Albert, S. K, N. Luna, A. L. Chopitol. 1993. Deer, Small Mammal, and Songbird Use of Thinned Piñon-Juniper Plots: Preliminary Results. Internet website: https://studylib.net/doc/11863745/deer--small-mammal-and-songbird-use-of-thinned-pinon-jun.
- Allen, C. 2002. Runoff, Erosion, and Restoration Studies in Piñon-Juniper Woodlands of the Southeastern
 Jemez Mountains (working paper). Midcontinent Ecological Science Center. Internet website:
 https://www.researchgate.net/profile/Craig_Allen4/publication/228586046_Runoff_Erosion_and_R
 estoration_Studies_in_Pinon-Juniper_Woodlands_of_the_Southeastern_Jemez_Mountains/links/
 0a85e537d057e642f9000000.pdf.
- American Petroleum Institute. 2009. Hydraulic Fracturing Operations—Well Construction and Integrity
 Guidelines. Guidance Document HFI. First Edition. American Petroleum Institute, Washington, DC.
 October 2009.
- Arid Land Innovation, LLC. 2015. East Mountain Community Wildfire Protection Plan Update. Prepared for
 Ciudad Soil and Water Conservation District 6200. June 22. Internet website:
 https://drive.google.com/file/d/1i7ct8jKBB80S2UxQrDThaO 9-XcKRzwA/view.
- Avian Power Line Interaction Committee. 2006. Suggested Practices for Avian Protection on Power Lines:
 The State of the Art in 2006. Internet website: https://www.nrc.gov/docs/ML1224/ML12243
 A391.pdf.
- Baker, L. L., and S. R. Durand. 2003. Prehistory of the Middle Rio Puerco Valley, Sandoval County. New Mexico Archaeological Society of New Mexico Special Publication No. 3. Eastern New Mexico University Printing Services, Portales, New Mexico.
- Barbour, M. T., J. Gerritsen, B. D. Snyder, and B. J. Stribling. 1999. Rapid Bioassessment Protocols for Use in Streams and Wadable Rivers. US Environmental Protection Agency. Pp. 5-1 to 5-5. Internet website: https://www.krisweb.com/biblio/gen_usepa_barbouretal_1999_rba.pdf.
- Batker, D., Z. Christin, C. Cooley, W. Graf, K. B. Jones, J. Loomis, and J. Pittman. 2014. Nature's Value in the Colorado River Basin. Earth Economics. Updated December 15, 2016. Internet website: https://drive.google.com/file/d/1eljFLBM3gPppuzOg1H9zbIT7zkPAvxPz/view.
- Bestelmeyer, B. T., J. R. Brown, K. M. Havstad, R. Alexander, G. Chavez, and J. E. Herrick. 2003. "Development and use of state-and-transition models for rangelands." *Journal of Range Management* 56: 114–126. As printed in 2003, New Mexico Rangeland and Ecological Assessment, USDA Natural Resources Conservation Service Ecological Site Descriptions.
- 35 BLM (United States Department of the Interior, Bureau of Land Management). 1981. Final Environmental 36 Assessment for the Timber Management Plan for the Albuquerque and Socorro Districts, New 37 Mexico. June 1981. Albuquerque District, New Mexico.



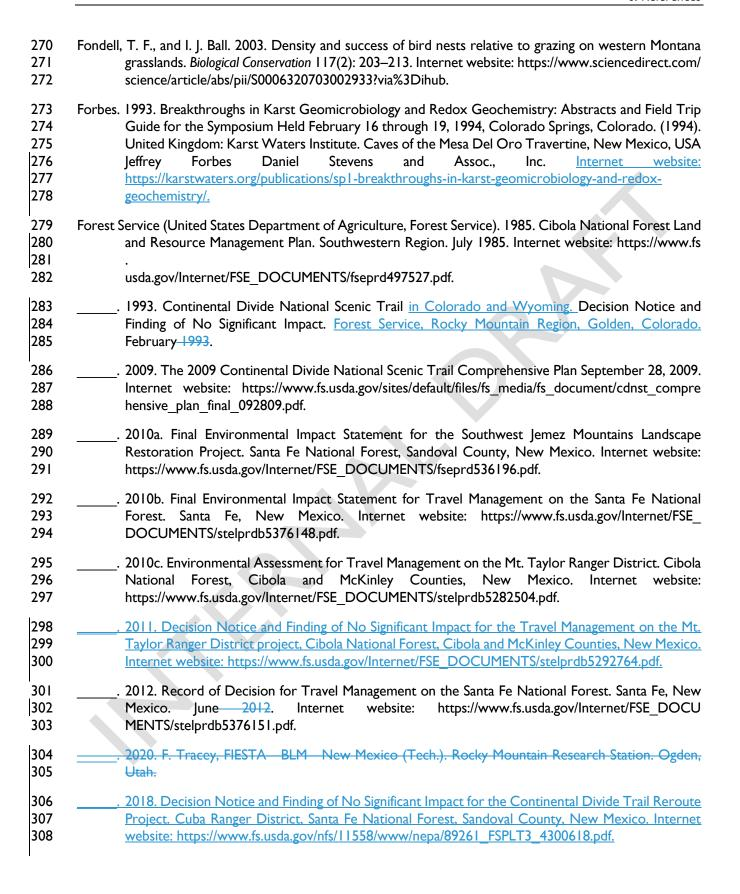






- 194 ______. 2019b. Labor Force Statistics from the Current Population Survey. Internet website:
 195 https://data.bls.gov/pdq/SurveyOutputServlet.
- Bureau of Reclamation, Sandia National Laboratories, US. Army Corps of Engineers. 2013. West-Wide Climate Risk Assessment: Upper Rio Grande Impact Assessment. Albuquerque: Bureau of Reclamation. Internet website: https://www.usbr.gov/watersmart/baseline/docs/urgia/URGIA MainReport.pdf.
- Cayan, D. 2013. The Southwest Climate of the Future-Projections of Mean Climate. Washington, DC
 National Climate Assessment. Internet website: https://www.researchgate.net/publication/31360
 9106_The_southwest_climate_of_the_future_-_projections_of_mean_climate.
- Center for Climate Strategies. 2005. Draft New Mexico Greenhouse Gas Inventory and Reference Case
 Projections. Prepared for the New Mexico Environmental Department. July 2005. Internet website:
 https://pdfs.semanticscholar.org/9ce2/230ceb4532aafefdf6e7267fb16ff54cb66d.pdf.
- CEQ (Council on Environmental Quality). 1997. Environmental Justice Guidance under the National Environmental Policy Act. December 10, 1997. Internet website: https://ceq.doe.gov/docs/ceq-regulations-and-guidance/regs/ej/justice.pdf.
- City Data. 2020. Placitas, New Mexico. Internet website: http://www.city-data.com/city/Placitas-New-10 Mexico.html.
- City of Albuquerque. 2014. Paseo del Volcan Corridor: Analysis of Economic Development Opportunities.
 Internet website: http://www.mrcog-nm.gov/DocumentCenter/View/3513/Paseo-del-Volcan-Study-Report-with-Technical-Appendices?bidld=.
- 214 City of Grants. 2019. History. Internet website: https://www.cityofgrants.net/about-grants-nm.
- Connelly, J. W., M. A. Schroeder, A. R. Sands, and C. E. Braun. 2000. Guidelines to manage sage grouse populations and their habitats. Habitat and Management, Sage Grouse Management. Wildlife Society Bulletin, Vol. 28, No. 4 (Winter 2000). Pp. 967–985. Internet website: https://www.fws.gov/southwest/es/documents/R2ES/LitCited/LPC_2012/Connelly_et_al_2000.pdf.
- Consumer Product Safety Commission. 2019. 2017 Annual Report of ATV-Related Deaths and Injuries.
 February 2019. Internet website: https://www.cpsc.gov/s3fs-public/atv annual%20Report%202017 for website.pdf.
- Cordell, L. S. 1984. Southwestern Archaeology. Annual Review of Anthropology. Vol. 13 (1984). Pp. 301–332. Internet website: https://www.annualreviews.org/doi/abs/10.1146/annurev.an.13
 .100184.001505.
- Crocker, K., and J. F. Glover. 2019. Reasonably Foreseeable Development (RFD) Scenario for Oil and Gas
 Activities: Rio Puerco Field Office, New Mexico. BLM, New Mexico State Office, New Mexico
 Reservoir Management Group, New Mexico. December 2019.
- Glover, J. F. 2020. Rio Puerco Field Office RMP: Reasonable Foreseeable Development (RFD) projections by alternative. BLM, New Mexico State Office, New Mexico Reservoir Management Group. May 24, 230 2020.
- Denevan, M. W. 1992. The Pristine Myth: The Landscape of the Americas in 1492. Pp. 369–371. Internet website: https://www.tandfonline.com/doi/abs/10.1111/j.1467-8306.1992.tb01965.x.

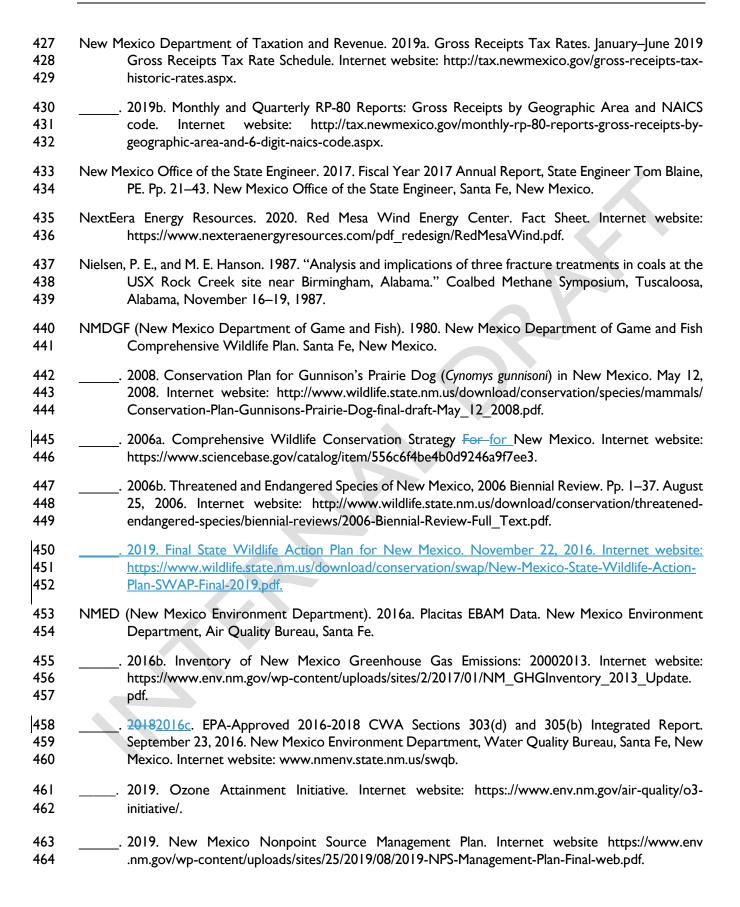
233 234	Energy Information Administration. 2019. NEW MEXICO New Mexico State Profile and Energy Estimate. Last Updated: January 17, 2019. Internet website: https://www.eia.gov/state/analysis.php?sid=NM.
235 236 237 238 239	ENMRD Forestry Division (Energy, Minerals and Natural Resources Department). 2010. New Mexico Statewide Natural Resource Assessment and Strategy and Response Plans. Energy, Minerals, and Natural Resources Department, Forestry Division. 1220 So. St. Francis Dr., Santa Fe, New Mexico 87105. Internet website: http://www.emnrd.state.nm.us/SFD/documents/New_Mexico Natural_ResourceAssessment.pdf.
240 241	Environ. 2009. Air Quality Modeling Study for the Four Corners Region. Santa Fe: New Mexico Environment Department Air Quality Bureau. Internet website: https://www.env.nm.gov/air-quality/ .
242 243 244 245	EPA (United States Environmental Protection Agency). Plan to Study the Potential Impacts of Hydraulic Fracturing on Drinking Water Resources. EPA, Office of Research and Development, Washington, D.C. November 2011. Internet website: https://www.epa.gov/sites/production/files/documents/hf_study_plan_110211_final_508.pdf.
246 247 248	2014. Air Quality Index. A Guide to Air Quality and Your Health. EPA-456. February 2014. Internet website: https://www3.epa.gov/airnow/aqi_brochure_02_14.pdf.
249 250	2016a. Climate Change Indicators: US and Global Temperature. Internet website: https://www.epa.gov/climate-indicators/climate-change-indicators-us-and-global-temperature.
25 I	2016b. Monitor Values Report. Internet website: https://www3.epa.gov/airdata/ ad_rep_mon.html.
252 253	2019a. National Ambient Air Quality Standards (NAAQS). Internet website: https://www.epa.gov/criteria-air-pollutants/naaqs-table.
254 255	2019b. 2018 Design Value Reports. Internet website: https://www.epa.gov/air-trends/air-quality-design-values#report.
256 257	2019c. Air Quality Index Report. Internet website: https://www.epa.gov/outdoor-air-quality-data/air-quality-index-report.
258 259	2020a. Level III and IV Ecoregions of the Continental United States. Internet website: https://www.epa.gov/eco-research/level-iii-and-iv-ecoregions-continental-united-states.
260 261	2020b. Inventory of US Greenhouse Gas Emissions and Sinks: 1990–2018. Internet website: https://www.epa.gov/ghgemissions/inventory-us-greenhouse-gas-emissions-and-sinks-1990-2018.
262 263	2020c. 2017 National Emissions Inventory. Internet website: https://www.epa.gov/air-emissions-inventories/2017-national-emissions-inventory-nei-data.
264 265	2020d. Greenhouse Gases Equivalencies Calculator—Calculations and References. Internet website: https://www.epa.gov/energy/greenhouse-gases-equivalencies-calculator-calculations-and-references.
266 267	2020e. Facility Level Information on GreenHouse gases Tool (FLIGHT). Internet website: https://ghgdata.epa.gov/ghgp/main.do?site_preference=normal#.
268 269	FEAST (Forest Economic Analysis Spreadsheet Tool). 2019. USFS workbook for use with IMPLAN data. Version January 2020 update.



309 310 311 312 313	Forest Service and BLM (United States Department of Agriculture, Forest Service and United States Department of the Interior, Bureau of Land Management). undated. Environmental Assessment for Continental Divide Trail Reroute. Santa Fe National Forest, Cuba Ranger District and BLM, Rio Puerco Field Office. Sandoval and Rio Arriba Counties, New Mexico. Internet website: https://www.fs.usda.gov/nfs/11558/www/nepa/89261_FSPLT3_4276987.pdf.
314 315 316	Forest Stewards Guild. 2018. McKinley County Community Wildfire Protection Plan: 2018 Update. McKinley County, New Mexico. July—2018. Internet website: http://www.emnrd.state.nm.us/SFD/FireMgt/documents/McKinleyCountyCWPPUpdate2018.pdf.
317 318	2020. Community Wildfire Protection Plan, Cibola County, New Mexico. July 2020. Internet website: https://foreststewardsguild.org/cibola-cwpp/.
319 320 321	Gallant, A. L., T. R. Whittier, D. P. Larsen, J. M. Omernik, and R. M. Hughes. 1989. Regionalization as a tool for managing environmental resources. EPA/600/3-89/060. US Environmental Protection Agency, Environmental Research Laboratory, Corvallis, Oregon.
322 323 324	Gannon, W. L. 1998. Bat survey of Five BLM Sites in West-Central New Mexico. Final Report to Bat Conservation International, Steve Schmauch. University of New Mexico, Albuquerque. December 6, 1998.
325 326 327	Gelbard, J.L. and J. Belnap. 2003. Roads as conduits for exotic plant invasions in a semiarid landscape. Conservation Biology 17: 420– 432. Internet website: https://www.fws.gov/southwest/es/documents/R2ES/LitCited/LPC_2012/Gelbard_and_Belnap_2003.pdf.
328	Golder Associates. 2017. Greenhouse Gas and Climate Change Report. Lake Oswego, Oregon.
329 330	Haefele, M., P. Morton, and N. Culver. 2007. Natural Dividends: Wildland Protection and the Changing Economy of the Rocky Mountain West. The Wilderness Society. Washington, DC.
331 332 333	Hardy, C. C., R. D. Ottmar, J. L. Peterson, J. E. Core, and P. Seamon. 2001. Smoke Management Guide for Prescribed and Wildland Fire: 2001 Edition. PMS 420-2. National Wildfire Coordinating Group, Boise, Idaho.
334 335 336	Hoag, J. C. 2005. Riparian/Wetland Project Information Series No. 19: Simple Identification Key to Common Willows and Cottonwoods of the Intermountain West. Riparian/Wetland Information Series 19, May 2005. ID# 6107. USDA-NRCS Aberdeen Plant Materials Center, Aberdeen, Idaho.
337 338 339	IMPLAN. 2016. IMPLANPro data for New Mexico counties. Calculations performed using the Forest Economic Analysis Spreadsheet Tool (FEAST). Version January 2020 update. Internet website: https://implan.com/.
340 341 342	Interagency Monitoring of Protected Visual Environments. 2019. Internet website: http://views.cira.colostate.edu/fed/SiteBrowser/Default.aspx?appkey=SBCF_VisSum. AQRV Summaries. Bandelier National Monument.
343 344 345	International Panel on Climate Change. 2007. Climate Change 2007: Synthesis Report. Contribution of Working Groups I, II and III to the Fourth Assessment Report of the Intergovernmental Panel on Climate Change (Core Writing Team: R. K. Pachauri and A. Reisinger, editors). Geneva, Switzerland.
346 347	2014. Climate Change 2014: Synthesis Report. Contribution of Working Groups I, II, III to the Fifth Assessment Report of the Intergovernmental Panel on Climate Change. Geneva, Switzerland.

- Jacobs, B. F. 2002. Southwestern US Juniper Savanna and Piñon-Juniper Woodland Communities: Ecological
 History and Natural Range of Variability. Internet website: https://www.fs.fed.us/rm/
 pubs/rmrs p051.pdf.
- Knight, R. L., K. J. Gutzwiller (editors). 1995. Wildlife and Recreationists: Coexistence Through Management and Research. Island Press, Washington, DC.
- Kotliar, B. N., B. W. Baker, and A. D. Whicker. 1999. A Critical Review of Assumptions About the Prairie
 Dog as a Keystone Species. US Geological Survey, Biological Resources Division, Midcontinent
 Ecological Science Center, Fort Collins, Colorado. September 1999.
- Lewis, C. E., and T. J. Harshbarger. 1976. 'Shrub and herbaceous vegetation after 20 years of prescribed burning in the South Carolina Coastal Plain." *Journal of Rangeland Management* 29: 13–8.
- Long, J. N. 1985. "A practical approach to forest density management." Forest Chronicle 61: 23–27.
- Lucas, S. G., G. S. Morgan, and K. E. Zeigler (editors). 2005. New Mexico's Ice Ages. New Mexico Museum of Natural History and Science. Internet website: https://nmdigital.unm.edu/digital/collection/bulletins/id/493/.
- Mangum, N. C. 1990. In the Land of Frozen Fires: A History of Occupation in El Malpais Country. Internet website: https://www.nps.gov/elma/learn/historyculture/upload/ELMA_hist.pdf.
- McGranahan, D. 1999. Natural Amenities Drive Rural Population Change. USDA. Economic Research
 Service. Internet website: https://www.ers.usda.gov/webdocs/publications/41047/13201
 aer781.pdf?v=42061.
- McLemore, V. T, G. H. Roybal, R. F. Broadhead, R. Chamberlin, R. M. North, and J. C. Osburn. 1984.
 Preliminary Report on the Geology and Mineral Resource Potential of the Part of McKinley, Cibola,
 and Santa Fe Counties, New Mexico. New Mexico Bureau of Mines and Minerals Resources, Open
 File Report 21. Socorro, New Mexico.
- McLemore, V. T., H. Roybal, R. F. Broadhead, R. Chamberlin, R. M. North, J. C. Osburn, W. Arkill, et al.
 1985. Northern Rio Puerco Resource area in Sandoval and Bernalillo Counties and adjacent part of McKinley, Cibola, and Valencia, New Mexico. New Mexico Bureau of Mines and Mineral Resources,
 Open/File Report 211. Internet website:
 https://geoinfo.nmt.edu/publications/openfile/downloads/200-299/211/ofr_211.pdf.
- McLemore, V. T., R. F. Broadhead, G. Roybal, W. L. Chenoweth, J. M. Barker, P. Copeland, M. R. Bowie, et al. 1986. A Preliminary Mineral-Resource Potential of Northwestern New Mexico; Introduction: New Mexico Bureau of mines and Mineral Resources, Open File Report 228. https://geoinfo.nmt.edu/publications/openfile/downloads/200-299/228/ofr_228.pdf.
- Merrill, M. D., B. M. Sleeter, P. A. Freeman, J. Liu, P. D. Warwick, and B. C. Reed. 2018. Federal lands greenhouse gas emissions and sequestration in the United States—Estimates for 2005–14: US Geological Survey Scientific Investigations Report 2018–5131. Internet website: https://doi.org/10.3133/sir20185131.
- Mid-Region Council of Governments. 2018. Collaborative Groundwater Monitoring Network, Aquifer
 Mapping Program. Stacy Timmons, Hydrogeologist, Aquifer Mapping Program Manager, Middle Rio
 Grande Council of Governments. May 2018. Internet website:
 https://geoinfo.nmt.edu/resources/water/cgmn/home.cfml.

388 389	County. County. Population. Internet website: https://www.mrcog-nm.gov/183/Torrance-
390	2019b. Estancia, Population. Internet website: https://www.mrcog-nm.gov/185/Estancia.
391	2019c. Moriarty, Population. Internet website: https://www.mrcog-nm.gov/186/Moriarty.
392 393	2019d. Valencia County, <u>Population</u> . Internet website: https://www.mrcog-nm.gov/189/Valencia-County.
394	2019e. Belen, Population. Internet website: https://www.mrcog-nm.gov/190/Belen.
395 396 397 398	-Miller, S. 2005. A Strategic Assessment of Forest Biomass and Fuel Reduction Treatments in Western States. US Department of Agriculture, Forest Service. Gen. Tech. Rep. RMRS-GTR-149. Fort Collins, Colorado: US Treatments in Western States Department of Agriculture, Forest Service, Rocky Mountain Research Station. Internet website: http://www.fs.fed.us/research/infocenter.html.
399 400	Miller S. G., R. L. Knight, and C. K. Miller. 1998. "Influence of recreational trails on breeding bird communities." <i>Ecological Applications</i> 8(1): 162–169.
401 402 403	Monsen, Stephen B., Richard Stevens, and Nancy L. Shaw (compilers). 2004. Restoring western ranges and wildlands. Gen. Tech. Rep. RMRS-GTR-136-vol-1. US Department of Agriculture, Forest Service, Rocky Mountain Research Station. Fort Collins, Colorado.
404 405 406	Moore M. M., C. A. Casey, J. D. Bakker, J. D. Springer, P. Z. Fulé, and W. W. Covington, and D. C. Laughlin. 2006.— "Herbaceous vegetation responses (1992–2004) to restoration treatments in a ponderosa pine forest." Rangeland Ecology & Management 59(2): 135–144. doi:10.2111/05-051r2.1.
407 408 409	Myers, H. C. 2009. Historic Roads and Trails Background for the Bureau of Land Management New Mexico, Rio Puerco Field Office. April 2009. Internet website: https://geoinfo.nmt.edu/resources/water/cgmn/ .
410 411 412	National Interagency Fire Center. 2009. Guidance for Implementation of Federal Wildland Fire Management Policy. February 13, 2009. Internet website: https://www.nifc.gov/policies/policies_documents/GIFWFMP.pdf.
413 414 415	New Mexico Commission of Public Records. 2019a. State Records Center and Archives. Chapter 2—Air Quality (Statewide). Part 3: Ambient Air Quality Standards. Internet website: http://164.64.110 .134/parts/title20/20.002.0003.html.
416 417	2019b. Research Resources: Land Grants. Internet website: http://www.nmcpr.state.nm.us/archives/research-resources/land-grants/.
418 419 420 421 422 423 424	New Mexico Department of Agriculture. 20162020. New Mexico Noxious Weed List Update (September 2016). Memorandum from Director/Secretary Jeff Witte to General Public. New Mexico Department of Agriculture, Office of the Director/Secretary, New Mexico State University, Las Cruces. October 19, 2016. July 10, 2020. Internet website: http://www.nmda.nmsu.edu/wpcontent/uploads/2016/11/Weed-List-memo-and-weed-list-2016 -pdf https://www.nmda.nmsu.edu/wp-content/uploads/2020/07/Weed-List-memo-and-weed-list-2020.pdf.
425 426	New Mexico Department of Finance and Administration. 2019. General Fund Year to Date Revenue Accrual. Internet website: http://www.nmdfa.state.nm.us/general_fund_year_to_date_accrual.aspx.



- 465 ______. 2020. Clean Water Act 303(d)/305(b) Integrated Report, 2018–2020. Internet website: https://www.env.nm.gov/surface-water-quality/303d-305b/.
- NMFRP (New Mexico Forest Restoration Principles). 2006. New Mexico Forest Restoration Principles. (2018, August 08). Internet website: https://wildearthguardians.org/press-releases/new-mexico-forest-restoration-principles/.
- NMFWHPC (New Mexico Forest and Watershed Health Planning Committee). 2004. The New Mexico Forest and Watershed Health Plan, An Integrated Collaborative Approach to Ecological Restoration. December 15, 2004. The New Mexico Forest and Watershed Health Plan. Internet website: http://www.emnrd.state.nm.us/main/documents/FWHPLAN033005.pdf.
- 474 NMSF (New Mexico State Forestry). 2008. USA, Energy, Minerals, and Natural Resources Department.
 475 (2008). New Mexico Forest Practices Guidelines. Santa Fe, New Mexico.
- Nolte, K. G. 1991. Fracturing-Pressure Analysis for Nonideal Behavior. Society of Petroleum Engineers. doi:10.2118/20704-PA. February I, 1991. Internet website: https://www.onepetro.org/journal-paper/SPE-20704-PA.
- NPS and Forest Service (United States Department of the Interior, National Park Service, and United States
 Department of Agriculture, Forest Service). 1982. National Wild and Scenic Rivers System; Final
 Revised Guidelines for Eligibility, Classification and Management of River Areas. Internet website:
 https://www.rivers.gov/documents/guidelines.pdf.
- Omernik, J. M. 1987. "Ecoregions of the conterminous United States." Map (scale 1:7,500,000). *Annals of the Association of American Geographers* 77(1): 118–125.
- 485 ______. 1995. "Ecoregions: A spatial framework for environmental management." In: *Biological Assessment*486 and Criteria: Tools for Water Resource Planning and Decision Making (W. S. Davis and T. P. Simon,
 487 editors). Lewis Publishers, Boca Raton, Florida. pp. 49-62.
- Page, R. R., C. A. Gilbert, and S. A. Dolan. 1998. A Guide to Cultural Landscape Reports: Contents, Process, and Techniques. Cultural Landscape Guidance Documents. 0-16-042855-6. US Department of the Interior, National Park Service, Park Historic Structures and Cultural Landscapes Program.
 Washington, DC.
- Paton, P. W. 1994. "The effects of edge on avian nest success: How strong is the evidence?" *Conservation Biology* 8: 17–26. Internet website: https://pdfs.semanticscholar.org/5fad/214b9880081f4f94efcb 92299a58b5d20d94.pdf.
- Pellant, M., P. L. Shaver, D. A. Pyke, J. E. Herrick, F. E. Busby, G. Riegel, N. Lepak, et al. 2018. Interpreting
 Indicators of Rangeland Health, Version 5. Tech Ref 1734-6. US Department of the Interior, Bureau
 of Land Management, National Operations Center, Denver, Colorado.
- Pritchard, D. 1998. Riparian Area Management: A User's Guide to Assessing Proper Functioning Condition and Supporting Science for Lotic Areas. US Department of Interior (BLM) Technical Reference 1737-15. Internet website: https://www.blm.gov/or/programs/nrst/files/Final%20TR%201737-16%20.pdf.

- Rahmstorf, S. G. 2012. Comparing Climate Projections to Observations up to 2011. Environmental Research
 Letters, 7:044035. Internet website: https://iopscience.iop.org/article/10.1088/1748-9326/7/
 4/044035.
- Raptor Research Foundation, Inc. 1981. Raptor Research Report No. 4, Suggested Practices for Raptor Protection on Powerlines. Internet website: https://raptorresearchfoundation.org/files/ 2016/05/RRR4 1981 Suggested Practices For Raptor Protection on Power Lines.pdf.
- Reijnen, R., and D. R. Foppen. 1994. "The effects of car traffic on breeding bird populations in woodland. I.
 Evidence of reduced habitat quality for willow warblers (*Phylloscopus trochilus*) breeding close to a highway." *Journal of Applied Ecology* 31: 85–94.
- Rio Rancho. 2019. Community Overview. Internet website: https://rrnm.gov/4185/Community-Overview.
- Robinson, S. K, F. R. Thompson III, T. M. Donovan, D. R. Whitehead, and J. Faaborg. 1995. Regional Forest Fragmentation and the Nesting Success of Migratory Birds. *Science* 267(5206): 1987–1990. Internet website: https://science.sciencemag.org/content/267/5206/1987.
- Robson, S. G., and E. R. Banta. 1995. Ground Water Atlas of the United States. Arizona, Colorado, New Mexico, Utah. US Geological Survey Hydrologic Atlas, HA 730-C. Internet website: http://pubs.usgs.gov/ha/ha730/ch_c/index.html.
- Rost, G. R., and J. A. Bailey 1979. "Distribution of mule deer and elk in relation to roads." *Journal of Wildlife Management* 43(3): 634–641.
- Rudzitis, G., and R. Johnson. 2000. "The impact of wilderness and other wildlands on local economies and regional development trends." USDA Forest Service Proceedings RMRS-P-15-VOL-2. Internet website: http://www.fs.fed.us/rm/pubs/rmrs_p015_2/rmrs_p015_2_014_026.pdf.
- 526 Sandoval County. 2013. Sandoval County Comprehensive Plan. New Mexico. Internet website: 527 http://www.sandovalcountynm.gov/wp-content/uploads/2017/06/cprk.pdf.
- 528 ______. 2019. County History. Internet website: https://www.sandovalcountynm.gov/about/sandovalcounty-history/.
- Saunders, D. A, R. J. Hobbs, and C. R. Margules. 1991. "Biological consequences of ecosystem fragmentation: A review." *Conservation Biology* 5: 18–32. doi:10.1111/j.1523-1739.1991.tb00384.x.
- Schmidt, K. M., P. J. Menakis, C. C. Hardy, J. W. Hann, and L. D. Bunnell. 2002. Development of Coarse-Scale Spatial Data for Wildland Fire and Fuel Management. Internet website: https://www.fs.fed .us/rm/pubs/rmrs_gtr087.pdf.
- 535 SEC, Inc. 2006. Community Wildfire Protection Plan, Cibola County, New Mexico. August 2006. Internet website: http://www.emnrd.state.nm.us/SFD/FireMgt/documents/completecwpp.2006.pdf.
- Sites Southwest. 2002. Placitas Open Space Master Plan. February 2002. Prepared for: City of Albuquerque
 Open Space Division. Internet website: https://www.cabq.gov/parksandrecreation/documents/
 placitasmasterplan.pdf.
- 540 Smith, M. D., R. S. Krannich, and L. M. Hunter. 2001. "Growth, decline, stability, and disruption: A longitudinal analysis of social well-being in four western rural communities." *Rural Sociology* 66: 425–450.

542 543 544	State of New Mexico Legislative Finance Committee. 2019. Understanding State Financial Policy. The General Fund. April 2018. Internet website: https://nmlegis.gov/Entity/LFC/Documents/Finance_Facts/finance%20facts%20GF.pdf.
545 546	State of New Mexico, Oil Conservation Division. 2019. County Production and Injection Summary Report. 2018. Internet website: http://www.emnrd.state.nm.us/OCD/statistics.html.
547 548 549	Stynes, D. J. 2005. National Park Service and US Department of the Interior, "Economic Significance of Recreational Uses of National Parks and Other Public Lands."- Utah Regional Depository. All US Government Paper 423. Internet website: https://digitalcommons.usu.edu/govdocs/423Documents.
550 551 552 553	SWCA (SWCA Environmental Consultants). 2006. East Mountain Community Wildfire Protection Plan. Prepared for Ciudad Soil and Water Conservation District and East Mountain Interagency Fire Protection Association. August 30, 2006. Internet website: http://www.emnrd.state.nm.us/SFD/FireMgt/documents/EastMountainCWPP.pdf.
554 555	2007. Middle Rio Grande Bosque Community Wildfire Protection Plan. December—2007. Internet website: http://www.emnrd.state.nm.us/SFD/FireMgt/documents/MRGBCWPP.pdf.
556 557 558	2008. Torrance County Community Wildfire Protection Plan. Prepared for Torrance County, New Mexico. May 30, 2008. Internet website: http://www.emnrd.state.nm.us/SFD/FireMgt/documents/TorranceFinalCWPP2.pdf.
559 560	2012a. Sandoval County, New Mexico, Community Wildfire Protection Plan. August 2012. Internet website: http://www.sandovalcountynm.gov/wp-content/uploads/2017/12/SC_CWPP_Aug12.pdf.
561 562 563	2012b. Valencia County Community Wildfire Protection Plan. Prepared for Valencia County. October—2012. Internet website: http://www.emnrd.state.nm.us/SFD/FireMgt/documents/Valencia CountyCWPP_Oct2012.pdf.
564 565 566	2016. 2016 Update of Torrance County Community Wildfire Protection Plan. August 2016. Internet website: http://www.claunchpinto.org/projects/wildfire-protection/2016_update-torrance-county .pdf.
567 568 569	
570 571	SWEeGAP (Southwest Regional Gap Analysis Project). 2020. Internet website: https://swregap.org/data/landcover/.
572 573 574	The Nature Conservancy. 1992. Evaluation of Existing and Potential Biological Special Management Areas in the Rio Puerco Resource Area, Bureau of Land Management. Prepared by William Dunmire, The Nature Conservancy, New Mexico Field Office.
575 576 577	Torrez, R. J. 1998. New Mexico Blue Book Cuarto Centennial Edition 1598—1998: A Cuarto Centennial History Of New Mexico. Internet website: https://nmahgp.genealogyvillage.com/cuarto_centennial.htm.
578 579	Torstenson, W. L. F., J. C. Mosley, T. K. Brewer, et al. 2006. "Elk, mule deer, and cattle foraging relationships on foothill and mountain rangeland." <i>Rangeland Ecology and Management</i> 59(1): 80–87.

Town of Bernalillo. 2019. History. Internet website: http://www.townofbernalillo.org/visitors/history_

580

581

of_bernalilo/index.php.

582 583	US Bureau of Economic Analysis. 2016. Regional Economic Accounts. Personal Income by County. Internet website: https://apps.bea.gov/itable/.
584 585	US Census Bureau. 2000. Decennial Census. Total population. 2000 Census Summary File I. Internet website: https://www.census.gov/main/www/cen2000.html.
586 587 588	2010. 2006–2010 American Community Survey 5-Year Population Estimates. <u>Internet website:</u> https://www.census.gov/programs-surveys/acs/technical-documentation/table-and-geography-changes/2010/5-year.html .
589 590	2017. 2013–2017 American Community Survey 5-Year Estimates. <u>Internet website:</u> https://www.census.gov/newsroom/press-kits/2018/acs-5year.html .
591 592 593	2019a. Poverty thresholds by Size of Family and Number of Children. Internet website: https://www.census.gov/data/tables/time-series/demo/income-poverty/historical-poverty-thresholds.html.
594 595	2019b. Small Area Income and Poverty Estimates (SAIPE) for 2017. Internet website: https://www.census.gov/data/datasets/2017/demo/saipe/2017-state-and-county.html.
596 597 598 599	USDA (United States Department of Agriculture). 2017. Cattle and Calves—Inventory and Sales. Year 2017 Census of Agriculture, National Agricultural Statistics Service. Longton Longton L
600 601 602 603	USDA NRCS (United States Department of Agriculture, Natural Resources Conservation Service). 2006. Land Resource Regions and Major Land Resource Areas of the United States, the Caribbean, and the Pacific Basin. US Department of Agriculture Handbook 296. Internet website: https://www.nrcs.usda.gov/wps/portal/nrcs/detail/soils/home/?cid=nrcs142p2_053624 .
604 605	2011. Soil Survey Staff, Natural Resources Conservation Service, United States Department of Agriculture. Web Soil Survey. Internet website: https://websoilsurvey.nrcs.usda.gov/.
606 607	2020. NRCS Field Office Technical Guide. Internet website: https://www.nrcs.usda.gov/wps/portal/nrcs/main/national/technical/fotg/.
608 609 610	US Department of Energy, National Renewable Energy Lab (NREL). 2020. Jobs & Economic Development Impact Models (JEDI). JEDI Land based Wind Model rel. W6.28.19. Internet website: https://www.nrel.gov/analysis/jedi/wind.html.
611 612 613	USDI (United States Department of the Interior). 2007. Renewable Energy Transmission Authority Act, NM Stat. §62-16A-10, Sec. 4B(5)-(6) (2007). https://law.justia.com/codes/new-mexico/2013/chapter-62/article-16a/1/2 .
614 615	2019. Payments in Lieu of Taxes (PILT): Individual PILT payments by county. Internet website: https://www.nbc.gov/pilt/counties.cfm.
616 617 618 619	USFWS (United States Department of Interior, Fish and Wildlife Service). 1988. Black Footed Ferret Recovery Plan (Original Approval: June 14, 1978). August 8, 1988. Internet website: https://www.fws.gov/montanafieldoffice/Endangered_Species/Recovery_and_Mgmt_Plans/Black-footed_Ferret_Recovery_Plan.pdf.

620 621 622	1999. Utah Field Office Guidelines for Raptor Protection from Human and Land use Disturbances. Internet website: https://fs.ogm.utah.gov/pub/mines/coal_related/MiscPublications/USFWS_Raptor Guide/RAPTORGUIDE.PDF.
623 624 625	2002. Final Recovery Plan for the Southwestern Willow Flycatcher. Region 2, US Fish and Wildlife Service, Albuquerque, New Mexico. August 30, 2002. Internet website: https://www.fws.gov/carlsbad/SpeciesStatusList/RP/20020830_RP_SWWF.pdf.
626 627	2011. Where is WNS Now? White Nose Syndrome Response Team. Internet website: https://www.whitenosesyndrome.org/where-is-wns.
628 629 630	2013. Black-Footed Ferret Recovery Plan, Second Revision. Region 6, US Fish and Wildlife Service, Denver, Colorado. November 2013. Internet website: https://www.fws.gov/mountain-prairie/es/species/mammals/blackfootedferret/2013NovRevisedRecoveryPlan.pdf.
631 632 633	2019a. IPaC (Information for Planning and Consultation). Resource list generated for Bernalillo, Cibola, McKinley, Sandoval, Torrance, and Valencia Counties. Internet website: https://ecos.fws.gov/ipac/location/VHS5JYRVFRCGLPERVQNO4CDHQQ/resources.
634 635 636	. 2021a. IPaC (Information for Planning and Consultation). Resource list generated for Bernalillo, Cibola, McKinley, Sandoval, Torrance, and Valencia Counties. Internet website: https://ecos.fws.gov/ipac/location/3BEFQQYJVREZHAUA6EWIKB5OAA/resources.
637 638	2019b2021b. USFWS, ECOS, Species Profile—Yellow-billed cuckoo (<i>Coccyzus americanus</i>), including species range in New Mexico. Internet website: https://ecos.fws.gov/ecp/species/3911https://ecos.fws.gov/ecp0/profile/species
639 640	Profile?sId=3911.
640 641 642 643	Profile?sId=3911. . 2019e2021c. USFWS, ECOS, Species Profile—Jemez Mountains salamander (<i>Plethodon neomexicanus</i>), including species range in New Mexico. Internet website: https://ecos.fws.gov/ecp/species/4095https://ecos.fws.gov/ecp0/profile/species/Profile?sId=4095 . . 2021d. USFWS, ECOS, Species Profile—American hart's-tongue fern (<i>Asplenium scolopendrium var. americanum</i>), including species range in New Mexico. Internet website: https://ecos.fws.gov/ecp/species/4232 .
640 641 642 643 644 645 646 647	Profile?sId=3911.
640 641 642 643 644 645 646 647 648 649	Profile?sld=3911.
640 641 642 643 644 645 646 647 648 649 650 651	Profile?sld=3911.

- West, C. J. 2000. "Naturalization and invasion of alien plants: Concepts and definitions." *Diversity and Distributions* 6: 93–107.
- White, E. M., D. B. Goodding, and D. J. Stynes. 2013. Estimation of National Forest Visitor Spending Averages
 from National Visitor Use Monitoring: Round 2. Gen. Tech. Rep. PNW-GTR-883. US Department
 of Agriculture, Forest Service, Pacific Northwest Research Station, Portland, Oregon.
- White, E. M. 2017. Spending patterns of outdoor recreation visitors to national forests. Gen. Tech. Rep. PNW-GTR-961. Portland, OR: U.S. Department of Agriculture, Forest Service, Pacific Northwest Research Station. Internet website: https://www.fs.fed.us/pnw/pubs/pnw_gtr961.pdf.
- Wiken, E. B. (compiler). 1986. Terrestrial Ecozones of Canada. Ecological Land Classification Series No. 19.
 Environment Canada, Hull, Quebec.
- Williams, C. F., M. J. Reed, and R. H. Mariner. 2008. A Review of Methods Applied by the U.S. Geological Survey in the Assessment of Identified Geothermal Resources. Open-File Report 2008–1296. Internet website: https://pubs.usgs.gov/of/2008/1296/pdf/of2008-1296.pdf.
- Wisdom, M. J., M. M. Rowland, and R. J. TauschJ. 2005. "Effective management strategies for sage-grouse and sagebrush: A question of triage?" *Transactions, North American Wildlife and Natural Resources Conference* 70: 206–227.
- Wood, H. E., R. W. Chaney, J. Clark, E. H. Colbert, G. L. Jepsen, J. G. Reeside, Jr., and C. Stock. 1941.
 "Nomenclature and correlation of the North American continental tertiary." *Bulletin of the Geological Society of America* 52: 1–48.
- 678 WRI (World Resources Institute). 2020. CAIT Data Explorer. Internet website: 679 http://cait.wri.org/historical/Country%20GHG%20Emissions?indicator [] = Total%20GHG%20Emissio 680 ns%20Excluding%20Land-Use%20Change%20and%20Forestry&indicator[]=Total%20GHG%20 681 Emissions%20Including%20Land-Use%20Change%20and%20Forestry&year[]=2014&sortIdx=NaN& 682 chartType=geo.
- Yarmaloy, C., M.; Bayer, and V. Geist et al. 1988. "Behavior responses and reproduction of mule deer (Odocoileus hemionus): Does following experimental harassment with an all-terrain vehicle Canadian Field Naturalist 102: 425–429.